













KEY

- Pedestrian Connection to Mailly Park
 Improved Access
- 2 Park Entry Signage
- 3 Passive Lawn Space Flexible Area
- Flexible Parking
 Gravel Roads and Parking Spaces
- (5) Path / Circulation
- 6 Picnic Area

- 7 Pavilion 60'x 30' Post and Beam Pavilion
- Active Recreation
 Volleyball, Bocce, Horseshoe Courts
- Nature Play
 Area for Playspace
- 10 Kayak Racks Parking Space
- Hand Carry Boat Launch Access and Storage
- 12 Bank Stabilization

- Rail Trail Access Signage / Klosk
- 14 Future Rail Trail Connector
- 15) Mown Paths Improved Pedestrian Trails
- 6 Boardwalk with Observation Deck Accessible
- (17) Observation Deck

Masterplan Background

•Connections to Rail Trail





















- 1 Pedestrian Connection to Mailly Park Improved Access
- 2 Park Entry Signage
- (3) Passive Lawn Space
- (4) Flexible Parking
- (5) Path / Circulation
- 6 Picnic Area

- 7 Pavilion 60'x 30' Post and Beam Pavilion
- (8) Active Recreation
- Volleyball, Bocce, Horseshoe Courts
- Nature Play
 Area for Playspace
- 10 Kayak Racks
- (1) Hand Carry Boat Launch
- (12) Bank Stabilization

- (13) Rail Trail Access Signage / Kiosk
- 14) Future Rail Trail Connector
- 15) Mown Paths
- (16) Boardwalk with Observation Deck
- 17 Observation Deck

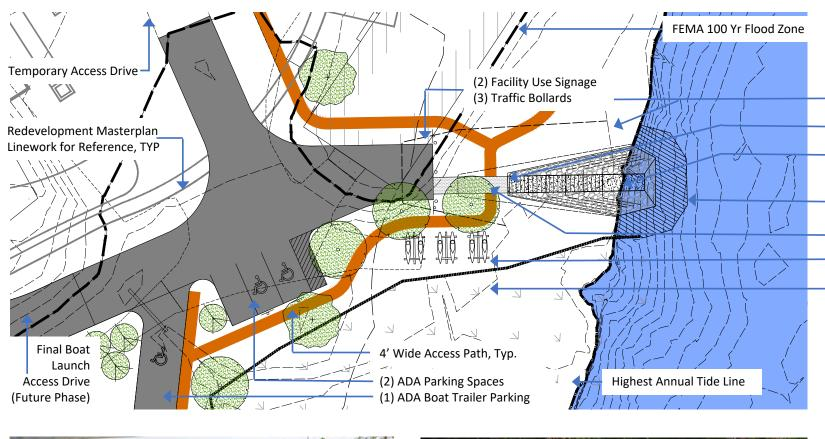














Approx. Limits of Living Shoreline Restoration Work

Steps w/ boat slide & handrail

18" x 12' Pre-Cast Concrete Planks w/ curbing each side of ramp

Riverbed Cleanup Area

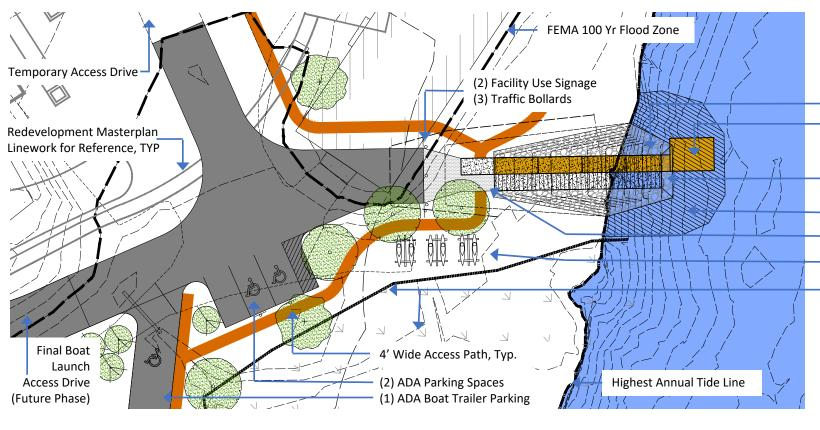
Paved Walkway (5% Max Slope)

(3) Kayak Storage Racks

Ramp Access in River Profile

Delineated Wetlands Boundary & 75' NRPA Setback







THE PERSON NAMED IN



ADA Access Plan

4' Depth –Riprap Stabilization

(4) 6'x16' Floats w/ (1) ADA Boat Launch Float

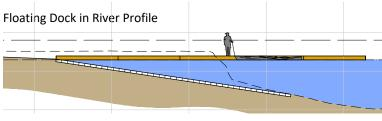
18" x 12' Pre-Cast Concrete Planks w/ curbing each side of ramp

Riverbed Cleanup Area

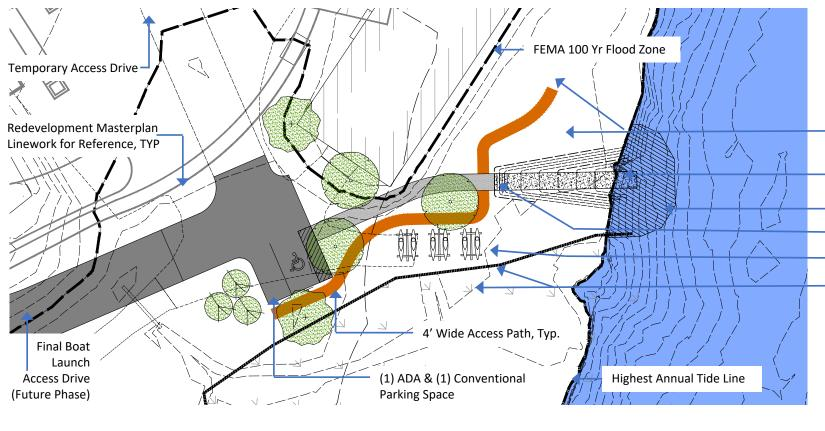
Paved Walkway (5% Max Slope)

(3) Kayak Storage Racks – 8 Boats / Rack

Delineated Wetlands Boundary & 75' NRPA Setback







Stair Access Plan

Approx. Limits of Living Shoreline Restoration Work

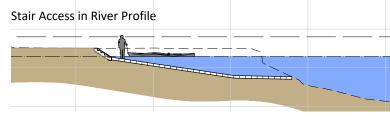
18" x 12' Pre-Cast Concrete Planks w/ curbing each side of ramp

Riverbed Cleanup Area

Steps w/ Boat Slide & Handrail

(3) Kayak Storage Racks – 8 Boats / Rack


Delineated Wetlands Boundary & 75' NRPA Setback












KEY

- Pedestrian Connection to Mailly Park
 Improved Access
- 2 Park Entry Signage
- Passive Lawn Space
 Flexible Area
- (4) Flexible Parking
- (5) Path / Circulation
- 6 Picnic Area

- 7 Pavilion 60'x 30' Post and Beam Pavilion
- (8) Active Recreation Volleyball, Bocce, Horseshoe Courts
- Nature Play
 Area for Playspace
- 10 Kayak Racks Parking Space
- (1) Hand Carry Boat Launch
- 12 Bank Stabilization

- (13) Rail Trail Access Signage / Kiosk
- 14 Future Rail Trail Connector
- 15) Mown Paths
- (16) Boardwalk with Observation Deck
- 17 Observation Deck







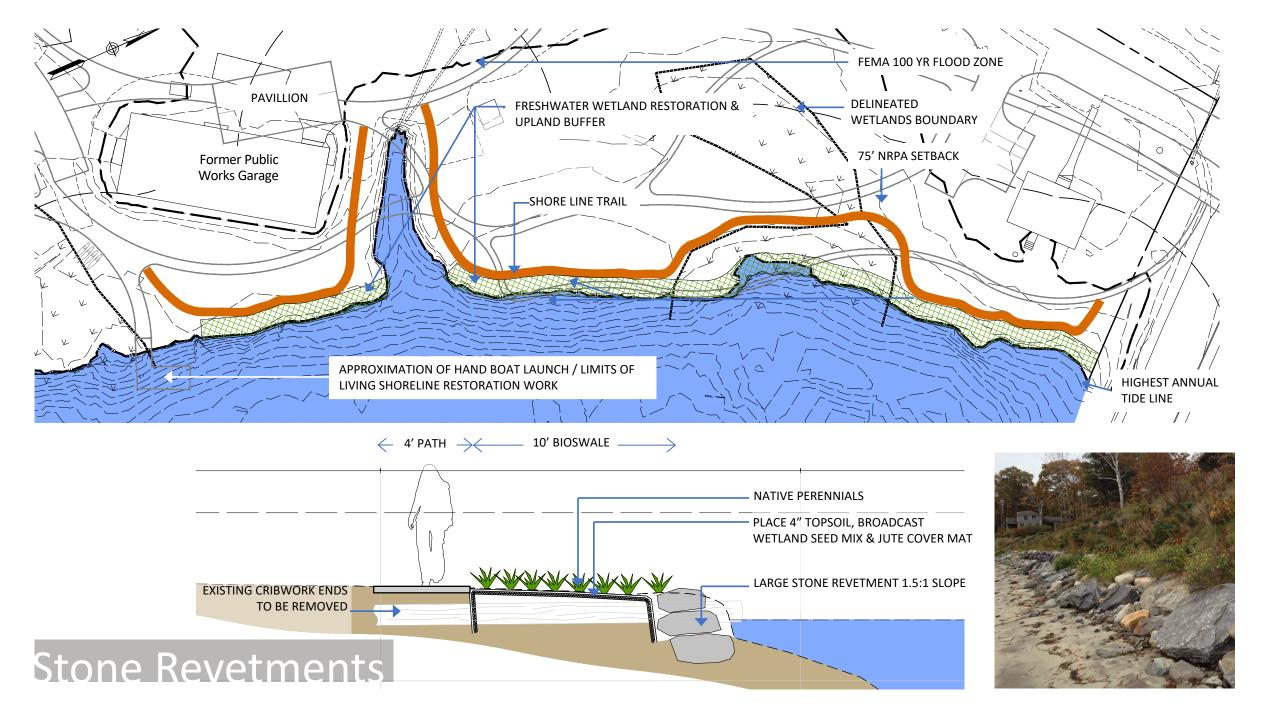










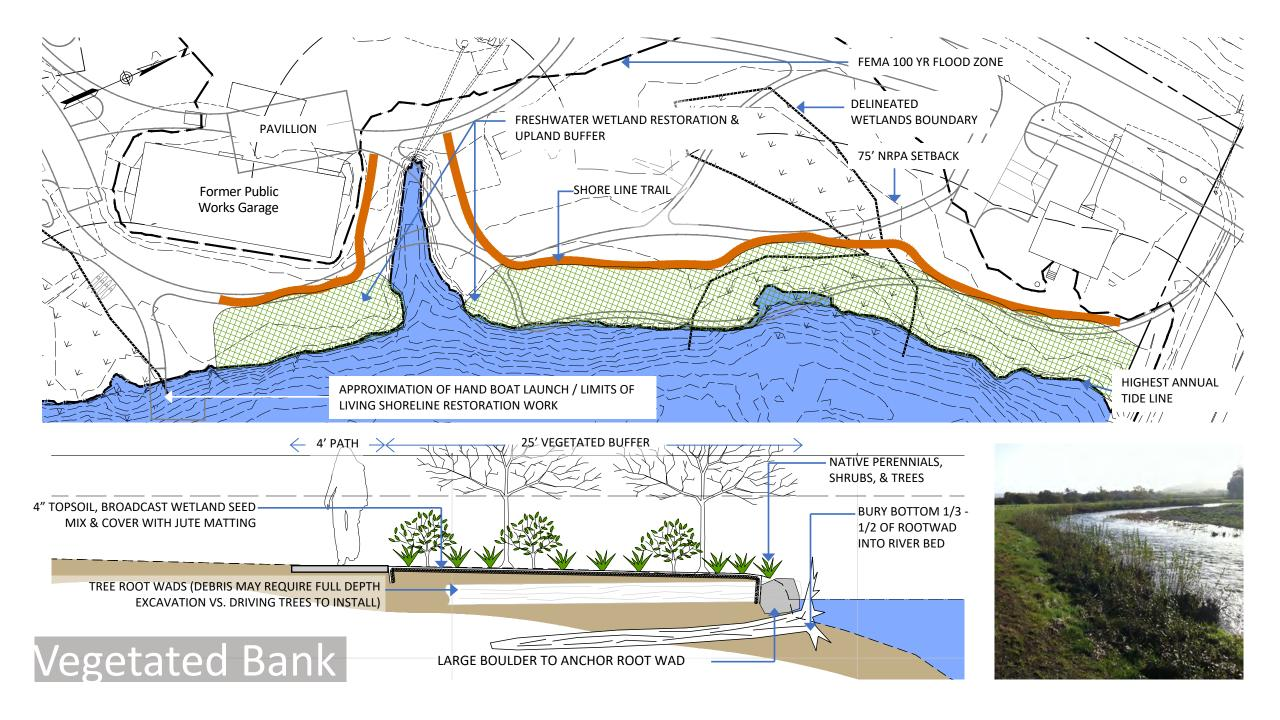












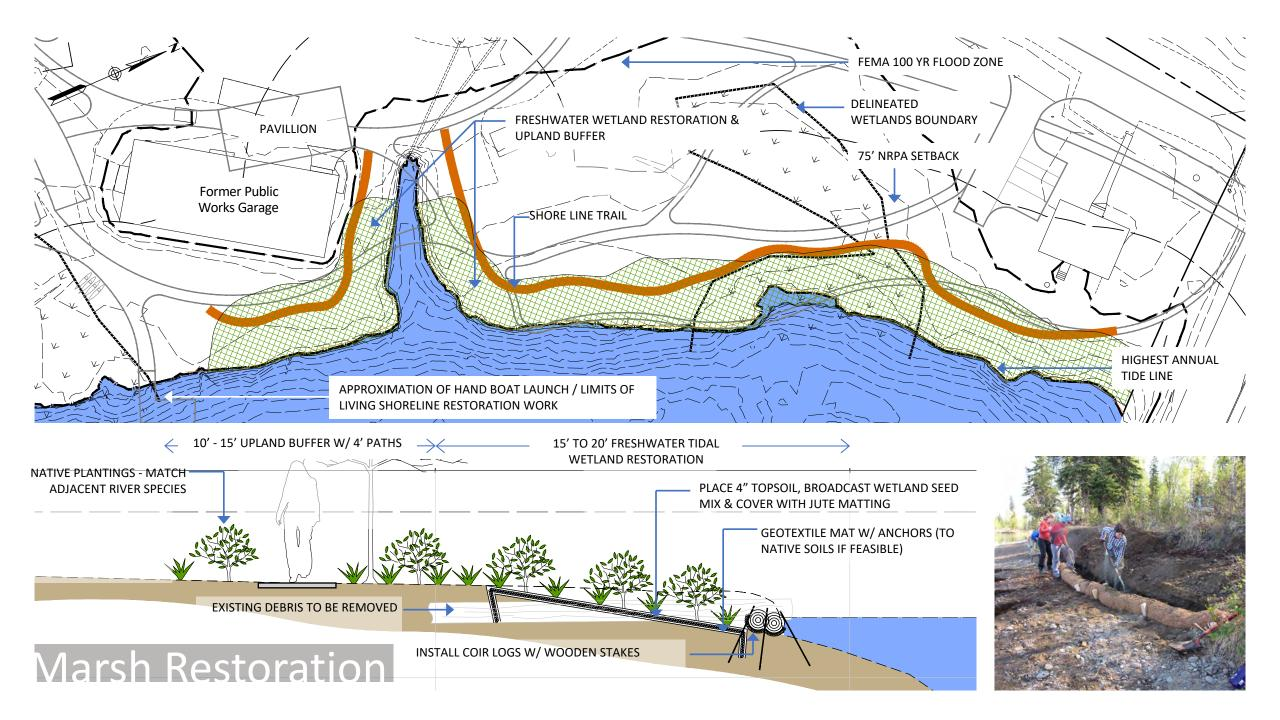










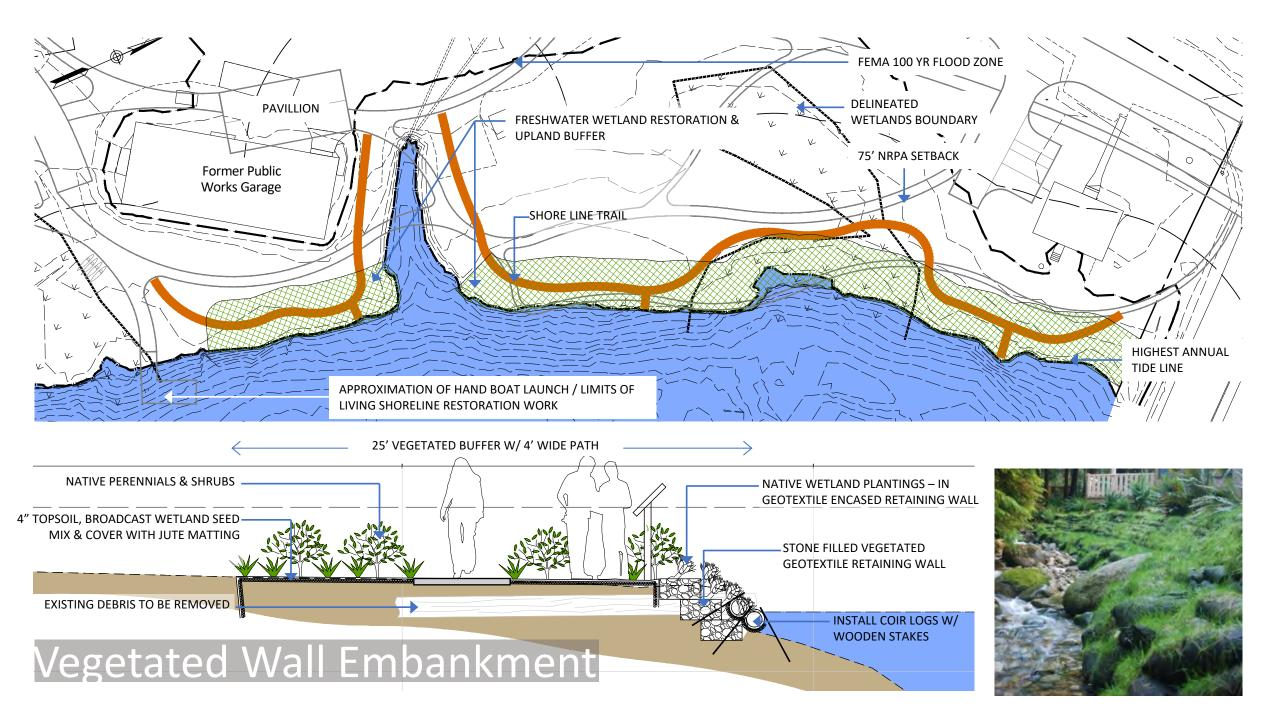










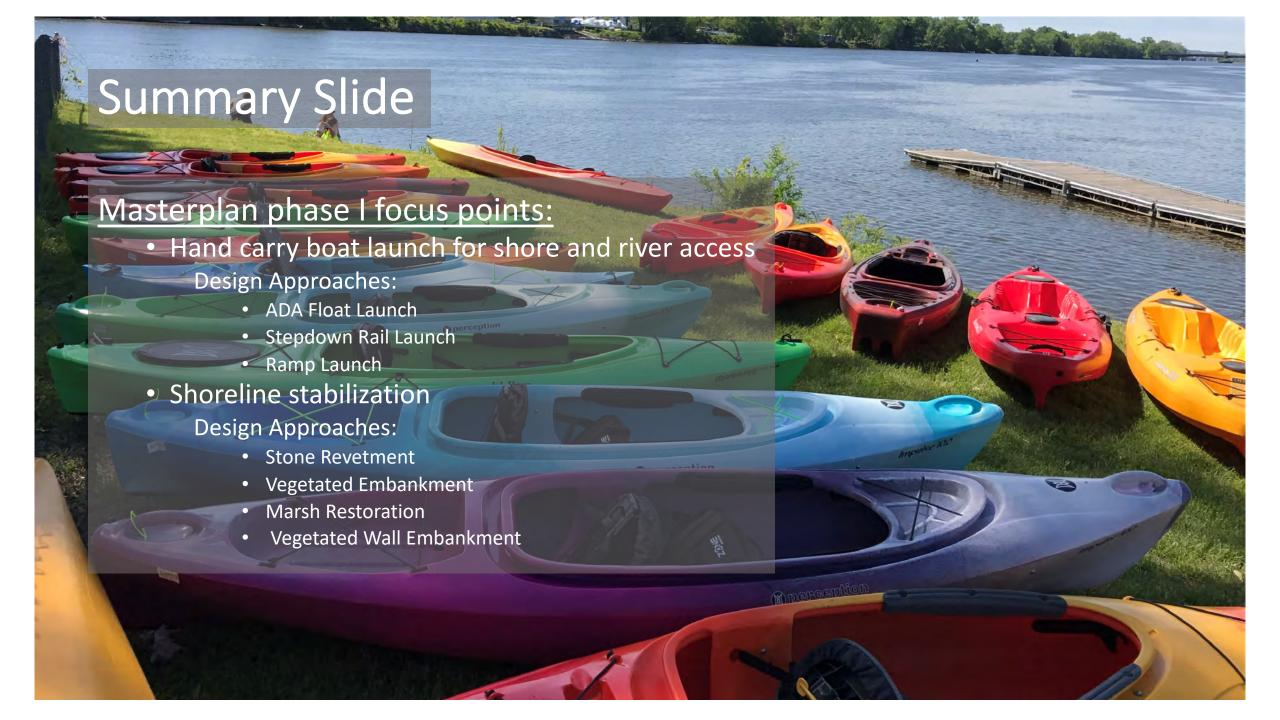




- 1 Pedestrian Connection to Mailly Park Improved Access
- 2 Park Entry Signage
- Passive Lawn Space
 Flexible Area
- (4) Flexible Parking
- (5) Path / Circulation
- 6 Picnic Area

- 7 Pavilion 60'x 30' Post and Beam Pavilion
- (8) Active Recreation Volleyball, Bocce, Horseshoe Courts
- Nature Play
 Area for Playspace
- (1) Hand Carry Boat Launch
- 10 Kayak Racks Parking Space
- 12 Bank Stabilization

- (13) Rail Trail Access Signage / Kiosk
- 14 Future Rail Trail Connector
- (16) Boardwalk with Observation Deck
- 17 Observation Deck





Schedule Review if Funding Becomes Available

- Design Development on Favored Elements Late Fall 2019
- Preferred Option Public Review Late Fall 2019 November 21st
- Permitting Winter / Early Spring 2020
- Construction Documents Winter / Early Spring 2020
- Bidding Late Spring / Early Summer 2020
- Construction Late Summer / Fall 2020