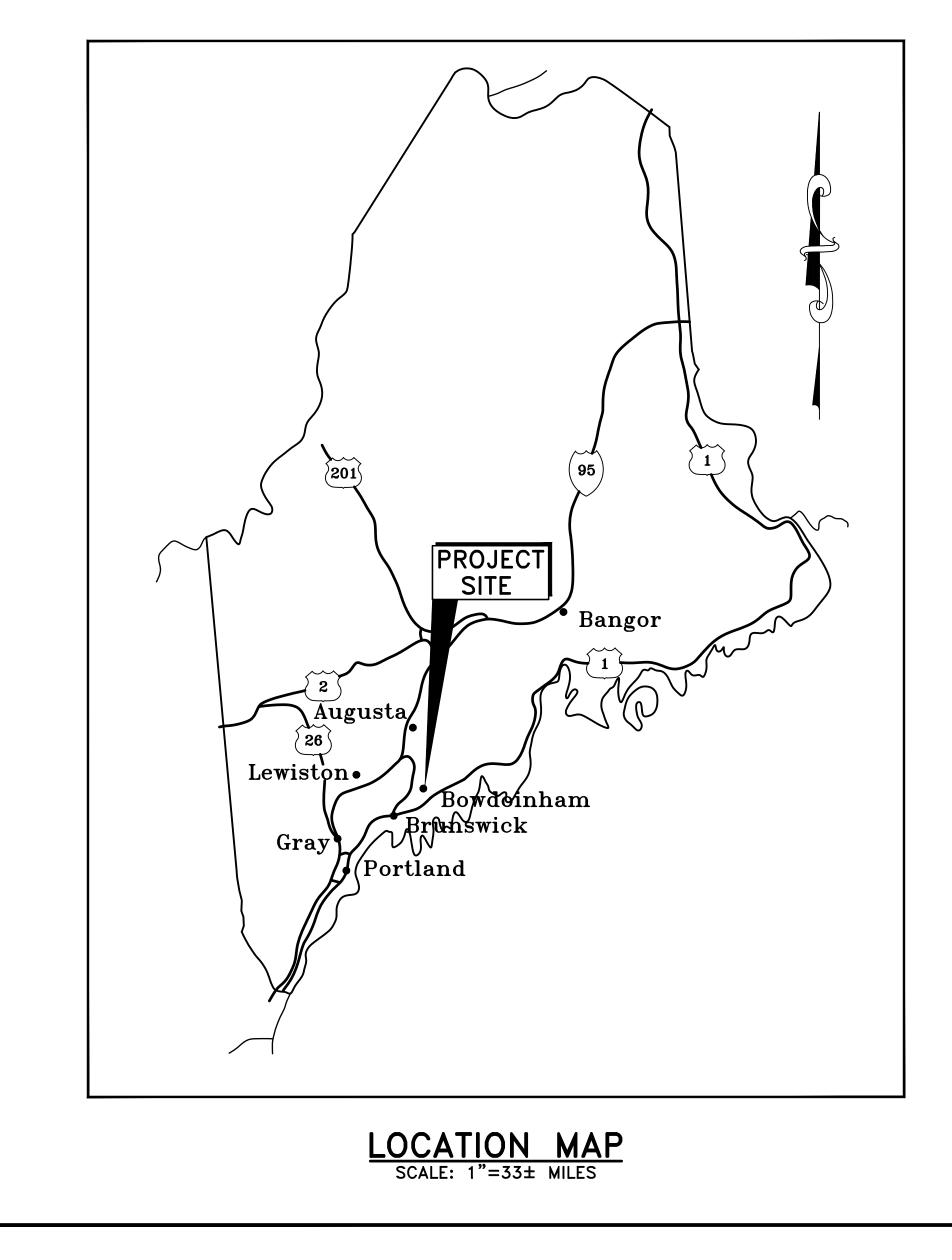
CONSTRUCTION DRAWINGS TOWN OFFICE PARKING EXPANSION

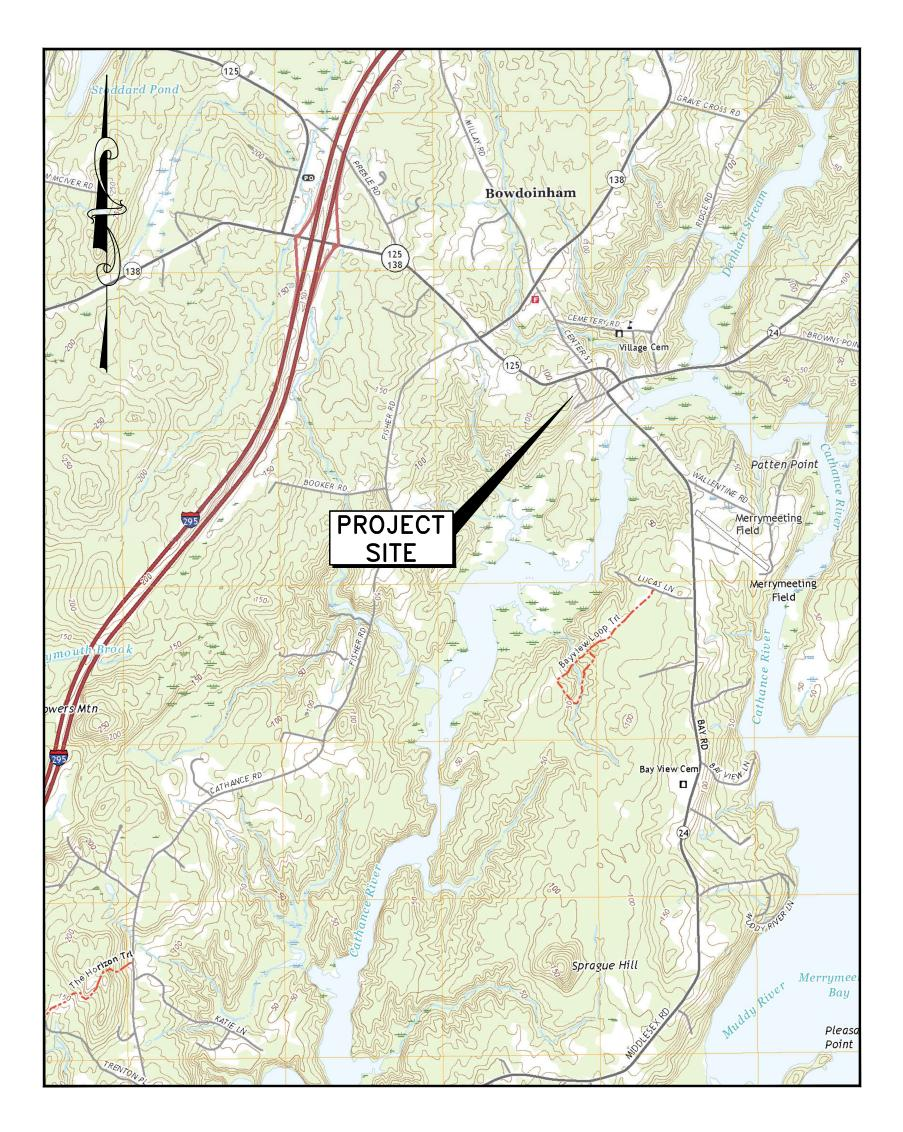


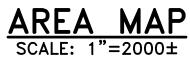
TOWN OF BOWDOINHAM

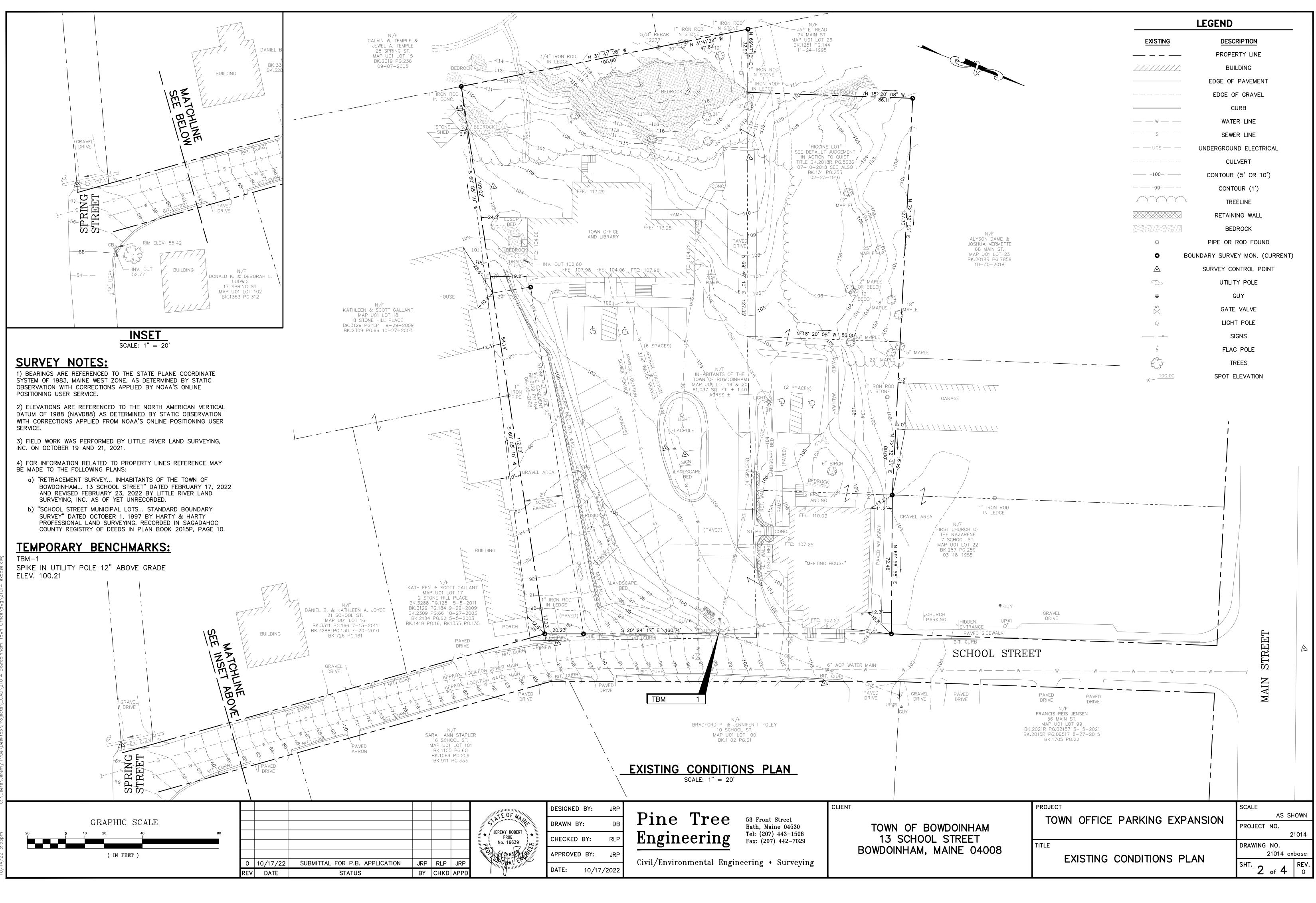
PINE TREE ENGINEERING, INC. 53 Front Street Bath, Maine 04530

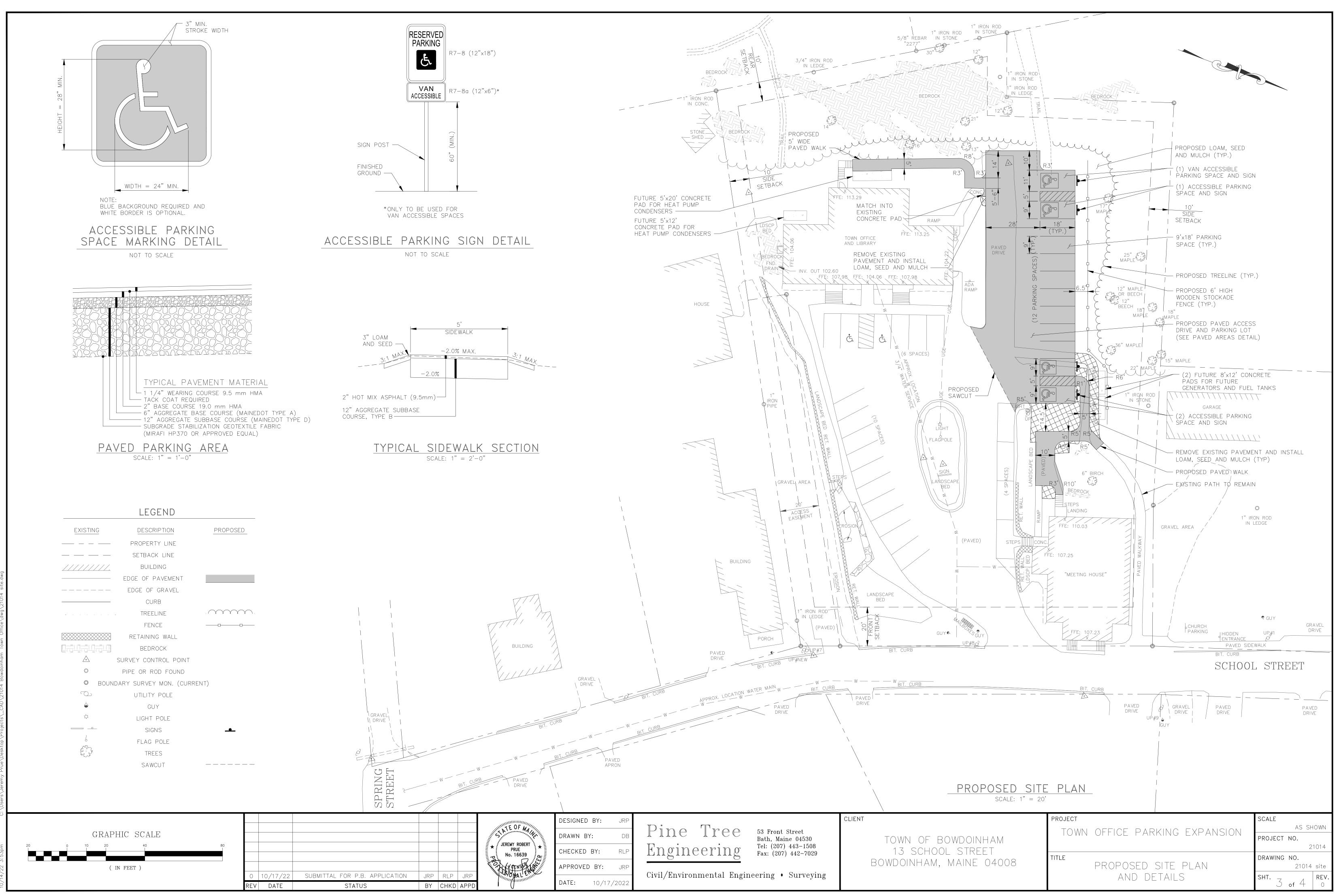
DRAWING INDEX

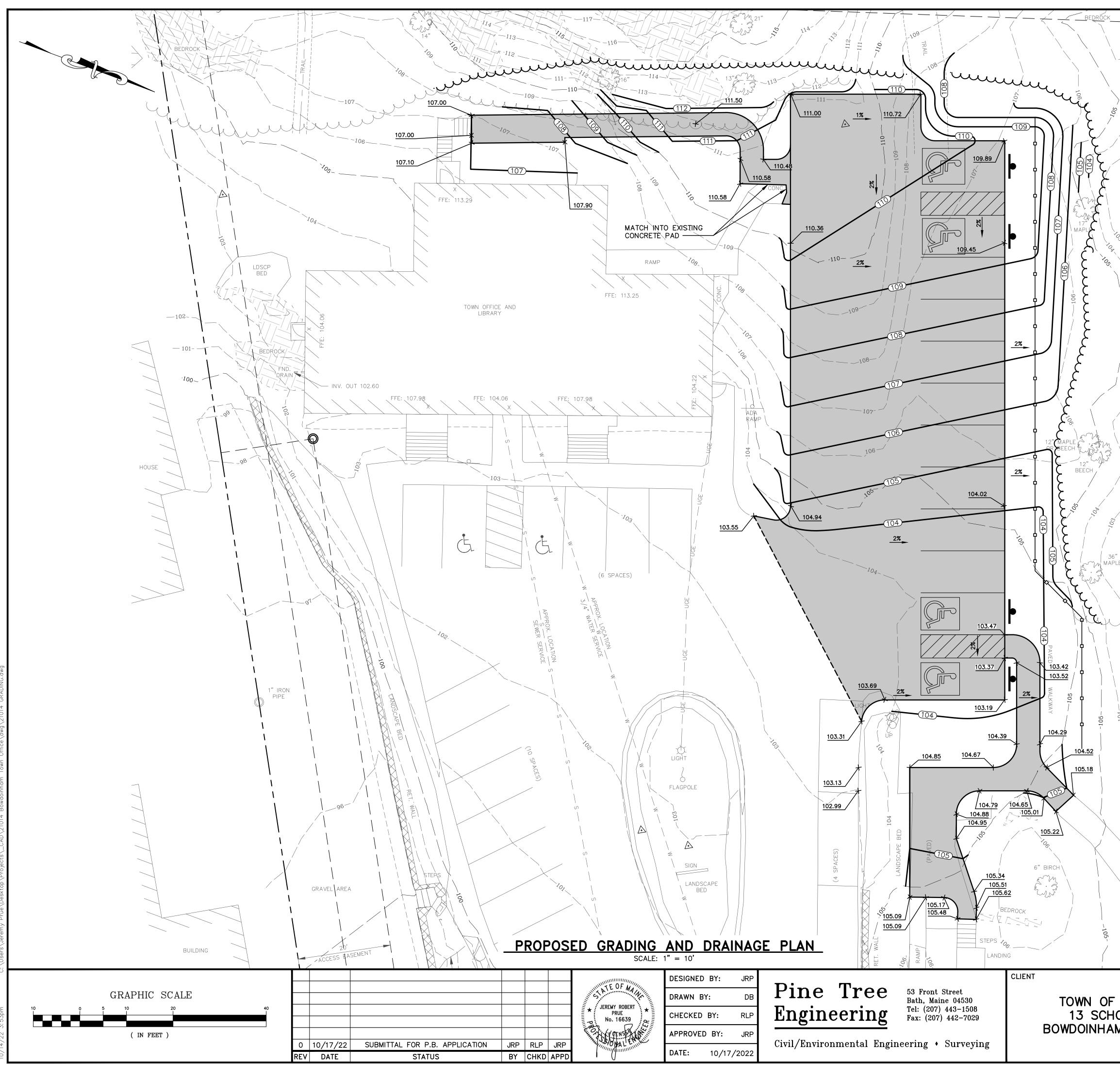
- COVER
- EXISTING CONDITIONS PLAN 2
- PROPOSED SITE PLAN AND DETAILS 3
- PROPOSED GRADING PLAN 4











		LEGEND	
	EVICTINO		
	EXISTING	DESCRIPTION PROPERTY LINE	PROPOSED
		PROPERTY LINE	
		SETBACK LINE	
	<u>/////////</u>	BUILDING	
		EDGE OF PAVEMENT	
		EDGE OF GRAVEL	
		CURB	
	W	WATER LINE	
	S	SEWER LINE	
		UNDERGROUND ELECTRICAL	
Ý Ý	L	INDERGROUND ELECTRICAL/TELECOM	Λ
		CULVERT	
		CONTOUR (5' OR 10')	(100)
	— — -99- — —	CONTOUR (1')	
		TREELINE	
		FENCE	
		RETAINING WALL	
		BEDROCK	
25" MAPLE		SURVEY CONTROL POINT	
	0	PIPE OR ROD FOUND	
	0	BOUNDARY SURVEY MON. (CURRENT)	
		UTILITY POLE	
	÷	GUY	
	wv X	GATE VALVE	
	¢	LIGHT POLE	
		SIGNS	
I I I I I I I I I I I I I I I I I I I	- L	FLAG POLE	
		TREES	
/ / / 5° k	The of th		100.00
/ / ¹ / ₂	× 100.00	SPOT ELEVATION	
00 18" MAPLE		SAWCUT	
LE			
22" 5" 15" MAPLE S S AMAPLE			
MAPLE SMAPLE			
future.			
1" IRON ROD			
	GARAGE		
i Vi AAA			
104			
	PROJECT		CALE AS SHOWN
BOWDOINHAM	TOWN OFFICE PAR	RKING EXPANSION $ _{P}$	ROJECT NO.
OOL STREET			21014
M, MAINE 04008	TITLE		RAWING NO. 21014 GRADING
	PROPOSED G	RADING PLAN	HT. A REV.
			4 of 4 0